GMFMC Data Collection Committee

October 17, 2016

CLS America
Gulf Seafood Institute (GSI)

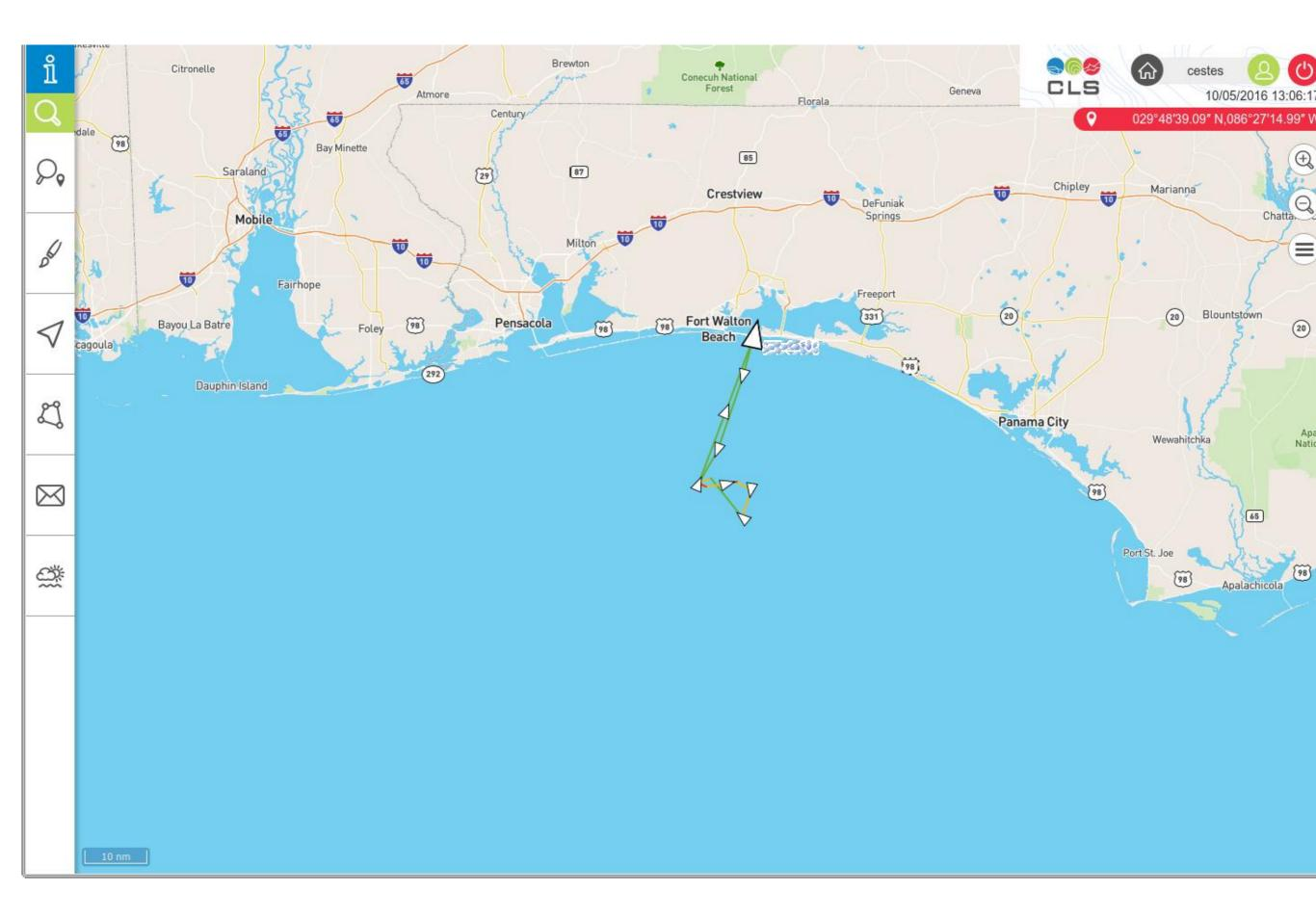
Electronic Logbook (ELB) Project

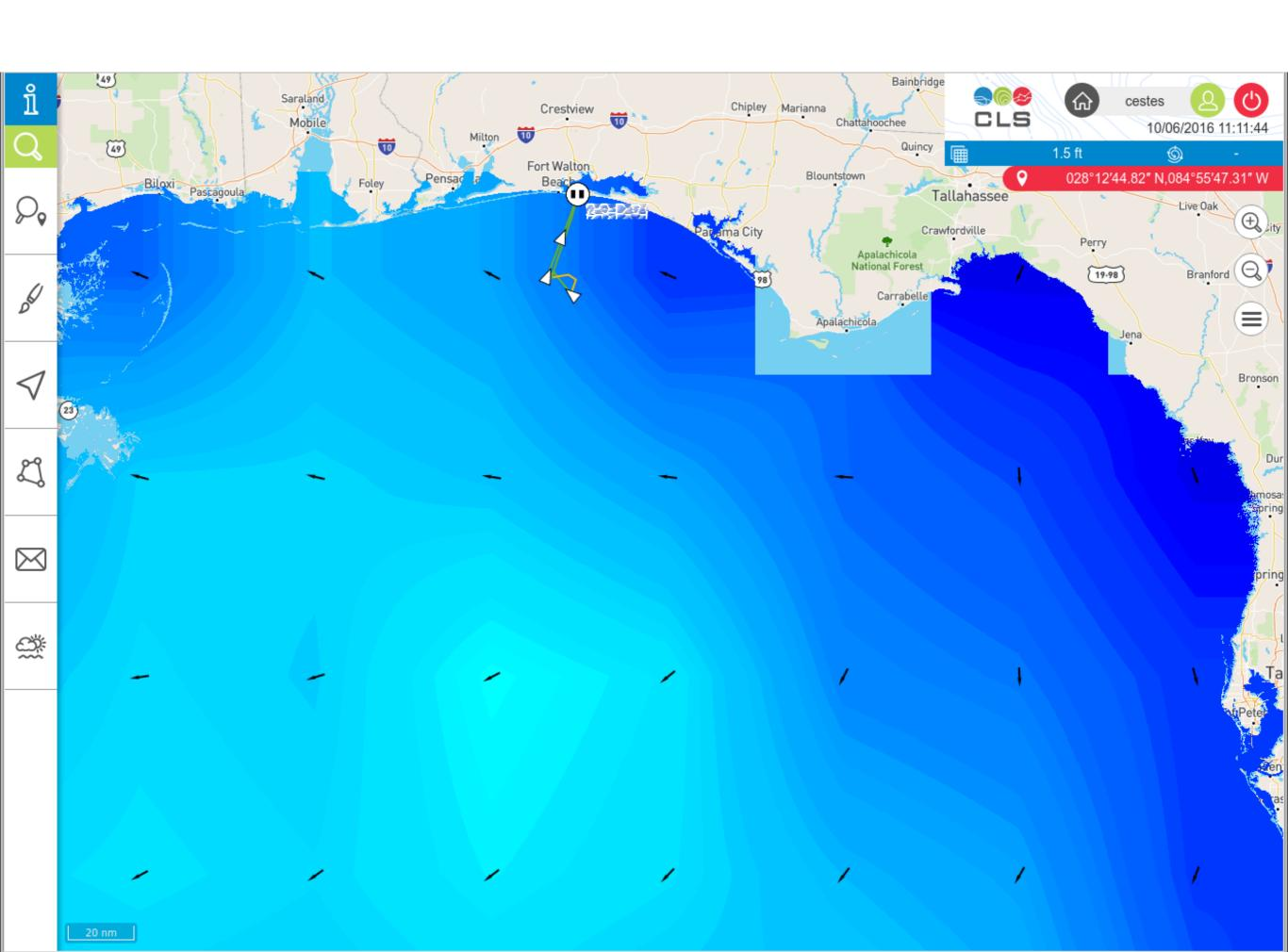
Goals

- Improve CFH data collection in GOM
 - Paper to ELB
 - Reduce uncertainty
 - Calibration of voluntary, validated data
- Trip level catch/effort database
- Augment MRIP data

Structure

- Voluntary participation with VMS
- Validated, trip reporting via satellite
- No hail in/hail out
- Calibrated to MRIP/state data Capture/recapture approach
- Participant equity/reward

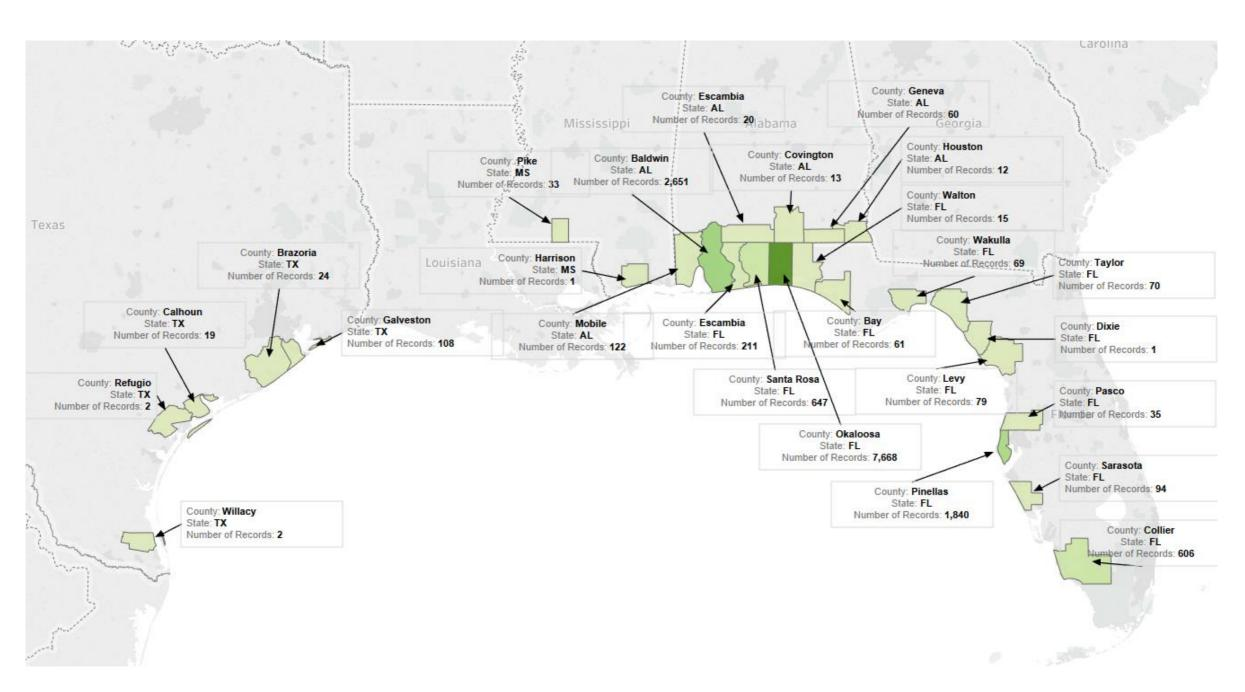




Installed Vessels

- Florida 120
- Alabama 94
- Mississippi 4
- Texas 16
 - TOTAL 234

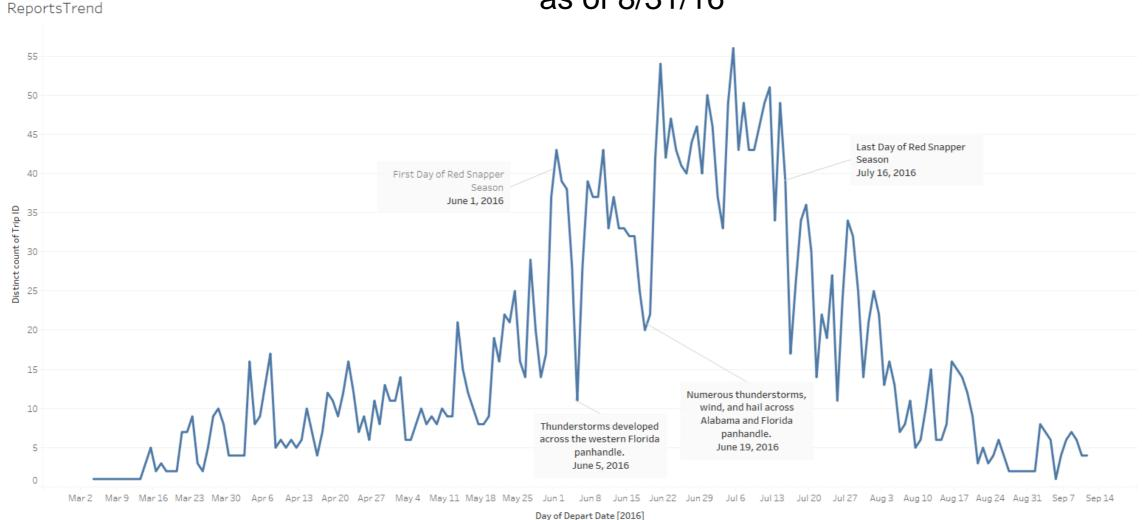
Vessel Trip Distribution



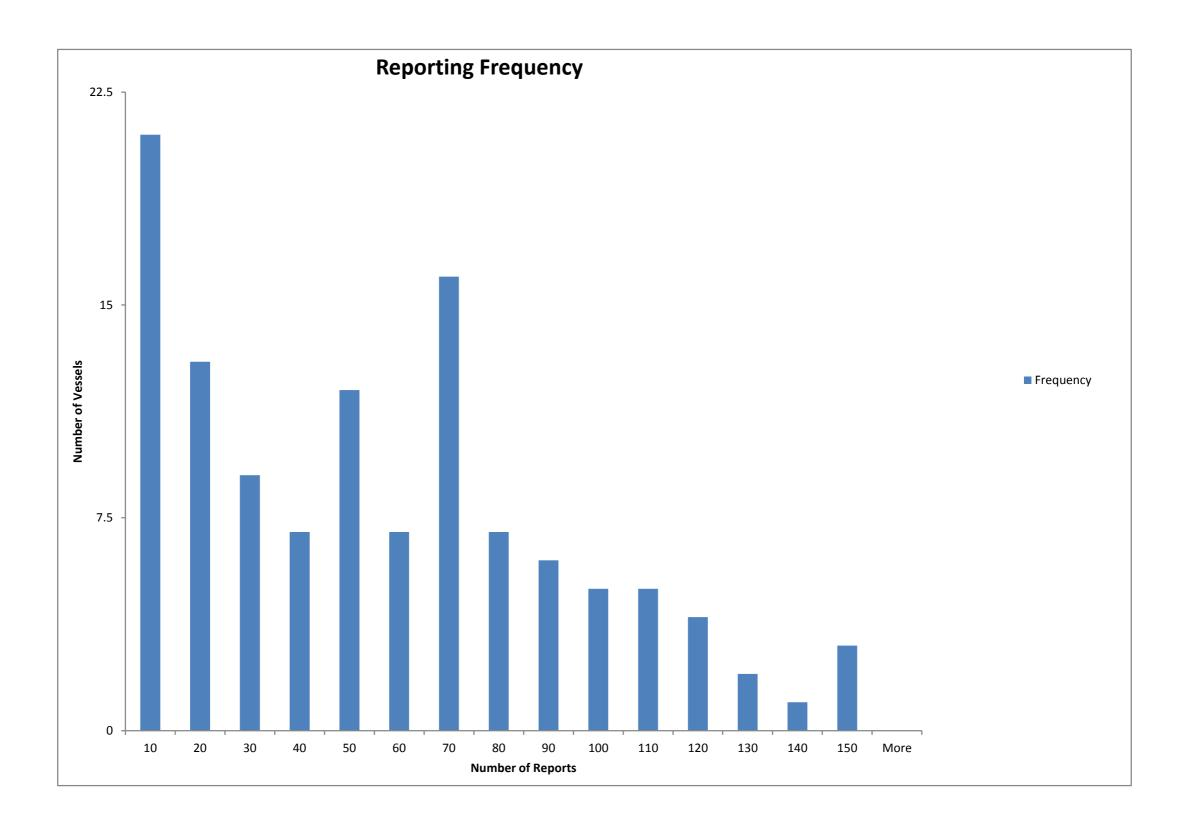
Vessel TripReports

Total Reports - 6073

as of 8/31/16



The trend of distinct count of Trip ID for Depart Date Day. The data is filtered on Depart Date Year, which keeps 2016.



Top 5 Species, # fish

		RIsd	RIsd	
<u>Species</u>	<u>Kept</u>	<u>Alive</u>	<u>Dead</u>	<u>Total</u>
Red Snapper	34824	37599	2243	74666
Vermilion Snapper	50154	6557	492	57203
Red Porgy	25186	2208	159	27553
Red Grouper	3788	19328	340	23456
Gray Triggerfish	3795	17458	134	21387
Totals 204265	117747	83150	3368	
% Total	57.6	40.7	1.6	

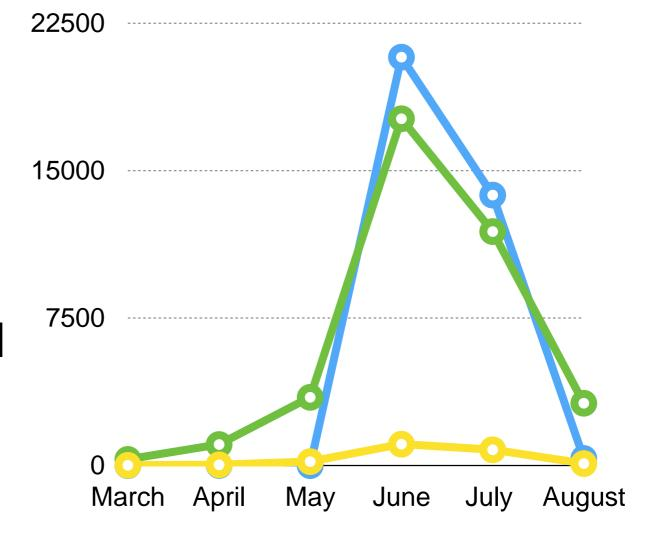
Mar 1 - Aug 31, 2016, Preliminary data

Red Snapper, 2016 Number of fish

Blue - Kept

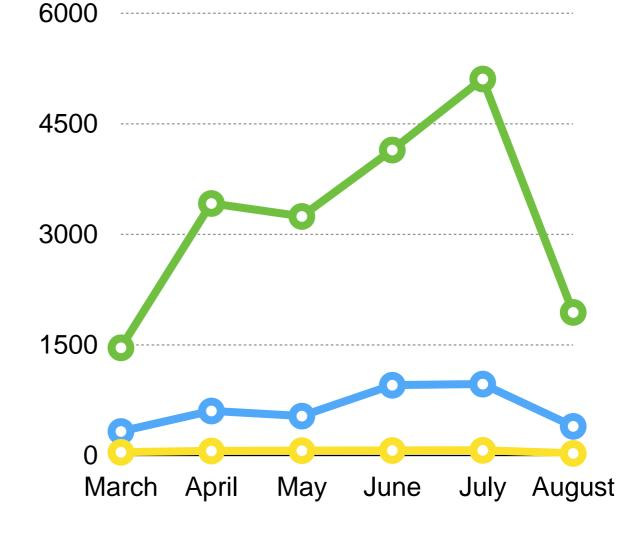
Green - Discard alive

Yellow - Discard dead



Red Grouper, 2016 Number of fish

- Blue Kept
- Green Discard alive
- Yellow Discard dead



Target Species Percentage of entries

Species Name	Primary	Second	OR
No Entry	16.2%	66.0%	36.5%
RS	47.3%	1.7%	23.2%
BLiner	22.5%	8.4%	12.6%
King Mack	14.5%	9.2%	9.9%
RG	11.4%	2.6%	7.0%
RP	3.0%	5.8%	4.4%
Gag	2.2%	3.9%	3.1%

Challenges

- Participation
 - Initial/Ongoing
- Calibration Coverage/Compliance/Variance
- Feedback
- Future



Table: Summary of trip information in for-hire data collection programs in the Atlantic and Gulf of Mexico.								F-5(b) Minimum Data Elements - Trip						
Survey Program	Trip ID (or program VTR number)		Trip End Date/Time	Trip Number	Trip Type (Headboat, Charter, Guide)	Gear Types	Targeted Species	Tournament	Fishing Area (Inland, Bays, Ocean)	Waterbody or Grid Identifier	Distance from Shore	Latitude/ Longitude	Surface Water Temperatur e	Depth Fished (Average; Shallowest; Deepest)
1 Atlantic HMS Non-														
Tournament Reporting		х	х		х	х		x						
2 Recreational Bluefin Tuna														
Landings		х	Х		х	Х		х						
3 Access Point Angler-Intercept Survey (APAIS)		х	х		х	х	х		х		х			
4 For-Hire Telephone Survey	x	х	x	x	х		х				х	x		
5 Large Pelagic Survey	Х	Х	х	х	х	х	х	х			х	х	Х	Α
6 GARFO Vessel Trip Reporting	x	x	x		x	x				x		x		
7 HMS Catch Card Census					1									
Program		х	х		х			x						
8 Southeast Region Headboat Survey (SRHS)	x	x	x	x	x					x		x		A,S,D
9 eTRIPS	X	X	Х	X	X	х	х		х	X		X		Α
10 RIDFW eTrips/eLog		х	х	х	х									
11 CT-Party and Charter Vessel Black Sea Bass Program		x			x					x				
12 NYSDEC	Х	х	х	х	х	Х	Х		х	х		х		Α
13 NJ-Party/Charter Boats participating in the Striped Bass Bonus Program		х								х			х	
14 Delaware Headboat and Charter Boat Logbook Program (authorized; not implemented)														
15 Maryland Charter Fisheries Logbook		х	х	х					х	х				
16 South Carolina Department of Natural Resources Charter Logbook Program	X	x		x	x	x	x		x	x	x			S,D
17 Snapper Check	Х		х		X									<u> </u>
18 iSnapper	Х	х	х	х	х		х		х	х	х	х		A,S,D
19 LDWF LA Creel Survey For- Hire		x	х	х										
20 Texas Marine Sport-Harvest			^	^										
Survey			х							х				
21 MRIP At Sea Headboat														
Discard Program: MF-VA	x	l x	<u> </u>	<u> </u>	<u> </u>	<u> </u>	l x	L x	L x	L x				

Table: Summary of vessel information in for-hire data collection programs in the Atlantic and Gulf of Mexico.		um Data Elemen ts - Vessel												
	()nerator	Vessel	Registratio	Guard Registratio	HMS Permit	IICTOTA	Dort Site		Contact Phone Number	of Vessel (Active/Ina	Seasonal or Year- round Operation			# of Crew on Trip
1 Atlantic HMS Non-Tournament Reporting	x	x	x	x	x	x	x	x	х					
2 Recreational Bluefin Tuna Landings					х		х							
3 Access Point Angler-Intercept Survey (APAIS)							x							
4 For-Hire Telephone Survey	х	х	х	х		х			х	х				
5 Large Pelagic Survey	х	х	х	х	х	х	х		х	х				х
6 GARFO Vessel Trip Reporting	x	х	x	х			х							x
7 HMS Catch Card Census Program	х	х			х		х							
8 Southeast Region Headboat Survey (SRHS)	х	x		x	x	x		x	x	x	x	x	x	x
9 eTRIPS	х	х	х	х	х	х				х				х
10 RIDFW eTrips/eLog	х	х	х	х			х							
11 CT-Party and Charter Vessel Black Sea Bass Program	х	х	х	x										
12 NYSDEC	х	х	х	х			х	х	х					х
13 NJ-Party/Charter Boats participating in the Striped Bass Bonus Program														
14 Delaware Headboat and Charter Boat Logbook Program (authorized; not implemented)														
15 Maryland Charter Fisheries Logbook	х	х	х	х				х	х					
16 South Carolina Department of Natural Resources Charter Logbook Program	x	x	x	x				x	x	x				

F-5(b) Minim

17 Snapper Check

19 LDWF LA Creel Survey For-Hire
20 Texas Marine Sport-Harvest Survey

18 iSnapper

22bMRIP At Sea Headboat Discard

Х

Х

Х

Χ

Χ

Χ

Χ

Χ

Χ

Χ

Χ

Χ

Χ

Program: Florida

Survey Program	of Anglers	of Hours Fishing	Tow/Soak Time		of Lines Used	Method(T rolling,	Bait Used	Types	Species	n	fish caught	ount Kept			weights	Condition
1 Atlantic HMS Non-Tournament Reporting						х	х	х	х	х	х			х	х	х
2 Recreational Bluefin Tuna Landings						х	х	х	х	х				х		х
3 Access Point Angler-Intercept Survey (APAIS)	х	х							х	х	х	х	х	х	х	х
4 For-Hire Telephone Survey	х	Х							Х							
5 Large Pelagic Survey	х	х		х	х	х	Х	х	х	х	х	х	х	х		
6 GARFO Vessel Trip Reporting	х	х	х						х			х				
7 HMS Catch Card Census Program									х					х	х	
8 Southeast Region Headboat Survey (SRHS)	x	x							x		x	x	x			
9 eTRIPS	х	х	х		х	х		х	х	х	х			х	Х	х
10 RIDFW eTrips/eLog	х	х							х	х	х					
11 CT-Party and Charter Vessel Black Sea Bass Program	х	х							х							
12 NYSDEC	х	х	х	х	х				х	х	х			х		
13 NJ-Party/Charter Boats participating in the Striped Bass Bonus Program	х	х							х		х	х	х	х		
14 Delaware Headboat and Charter Boat Logbook Program (authorized; not implemented)																
15 Maryland Charter Fisheries Logbook	х								х	х	х				Х	
16 South Carolina Department of Natural Resources Charter Logbook Program	x	х				x			х	х	х	х	х		x	х
17 Snapper Check	x											x	x	x	X	х
18 iSnapper	х	Х							Х	Х	Х	Х	х	Х	Х	Х
19 LDWF LA Creel Survey For-Hire	x															
20 Texas Marine Sport-Harvest Survey		х					х		х		х			х		
21 MRIP At Sea Headboat Discard Program: ME-VA	х	х							х	х	х			х		
22 MRIP At Sea Headboat Discard Program: NC-GA	х	х							х	x	х			х		

Weights

Discard

Acknowledgements

- · CLS America
- Gulf Seafood Institute (GSI)
- Alabama, Florida, Mississippi, Texas
- SERO
- SEFSC
- MRIP
- GMMFC
- Charterboat Associations
- CFH Owners/Captains
- GMFMC